Historic Licking Riverside Neighborhood

Covington, Kentucky

Historic Licking Riverside Neighborhood

COVINGTON, KENTUCKY s a Great Neighbol

FIGHBORHOOD

ORIC LICKING RIVERSI

Historic Licking Riverside Neighborhood

Mayor Carran's video interview is 2:30 ong. It will start on its own, but stick

C.C.

ric Licking Riverside Neighborhood

What Makes A Place Great?

APA: Great Places in America

Ohio River

Each year, APA recognizes outstanding people, planning work, and places — representing the best in planning and community impact. During National Community Planning Month each October, we celebrate how planning improves lives and communities of lasting value.

APA has defined characteristics and guidelines for great neighborhoods, public spaces, and streets. Learn more about each one of them below.

Great Neighborhoods

Great Public Spaces

Great Streets

Since 2007 when the program began, 245 "Great Places" have been designated across America. Explore each of them online using APA's Great Places in America Story Map. From international icons to small town squares these places represent the very best of America's urban, suburban, and rural communities ...and everything in between.

"There is no logic that can be superimposed on the city; people make it, and it is to them, not buildings, that we must fit our plans."

ric Licking Riverside Neighborhood

2013 APA "Great Neighborhood"

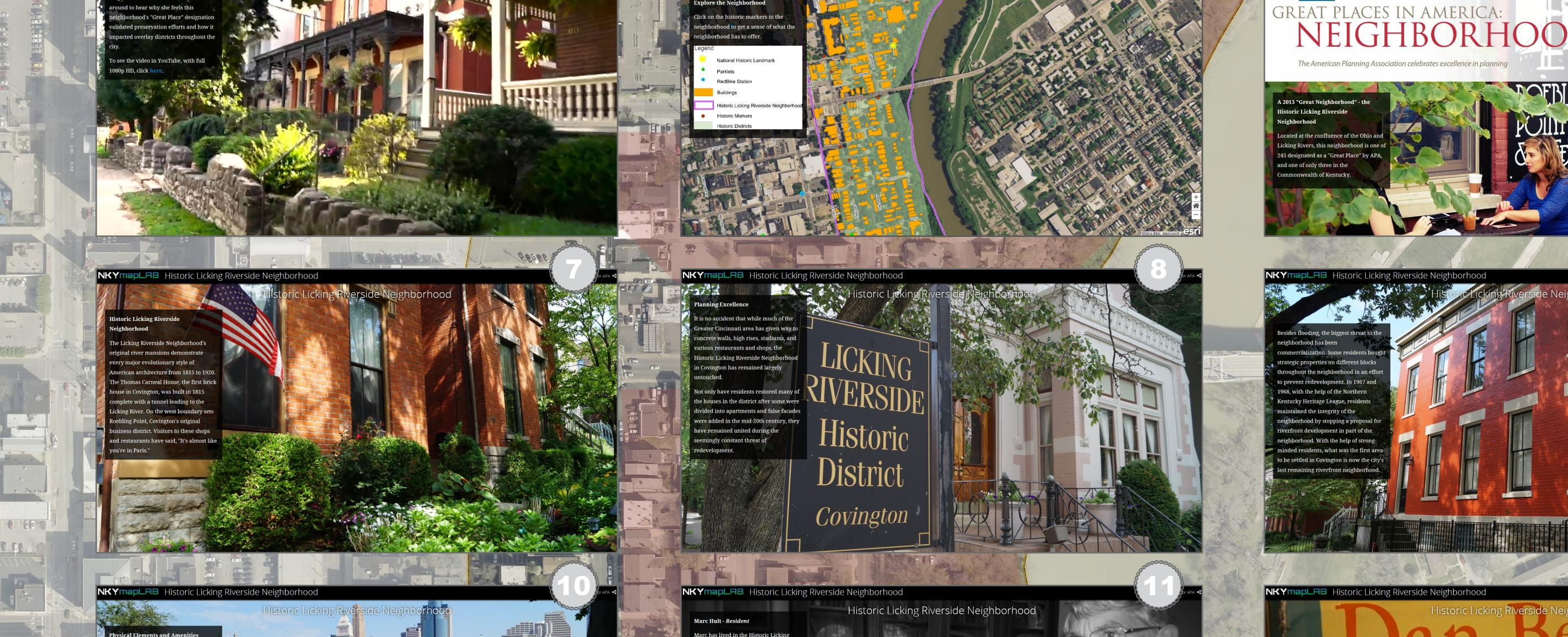
The Inte

Sherry Carran - Mayor, City of Covington Mayor Carran has been a leader in the city

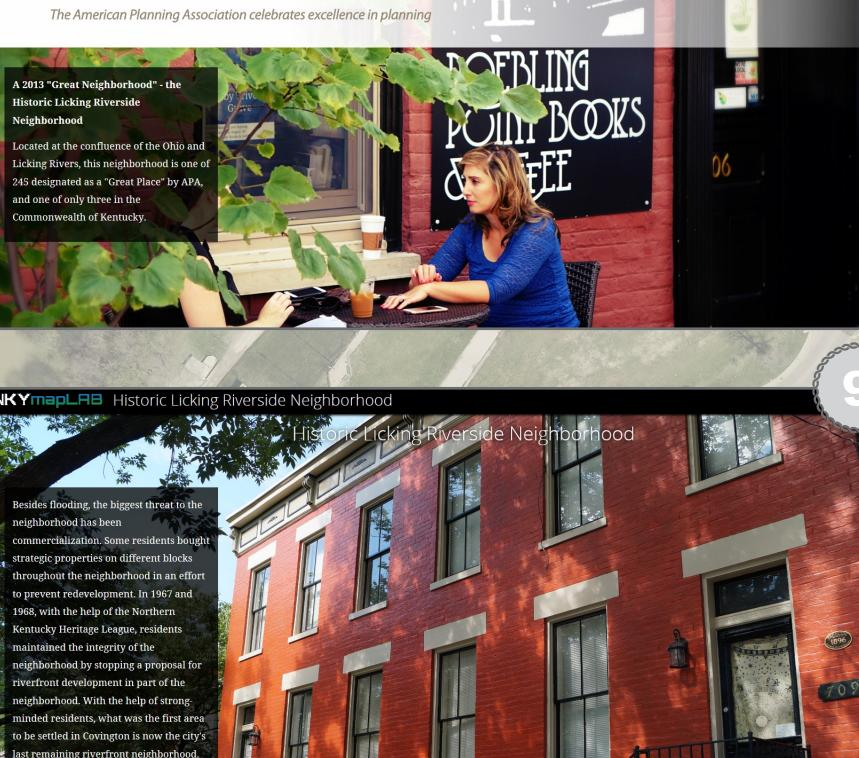
NKYmapLRB Historic Licking Riverside Neighborhood

for over ten years, serving three terms as ty commissioner and currently as

NKYmapLRB Historic Licking Riverside Neighborhood



Riverside Neighborhood for almost 20



NKYmapLAB Historic Licking Riverside Neighborhood

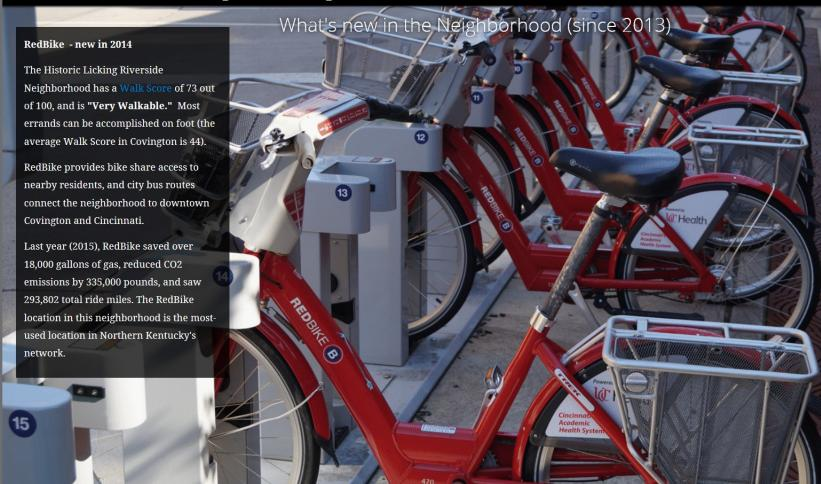
Marc's video interview is 2:00 long. It will

Historic Licking Riverside Neighborhood





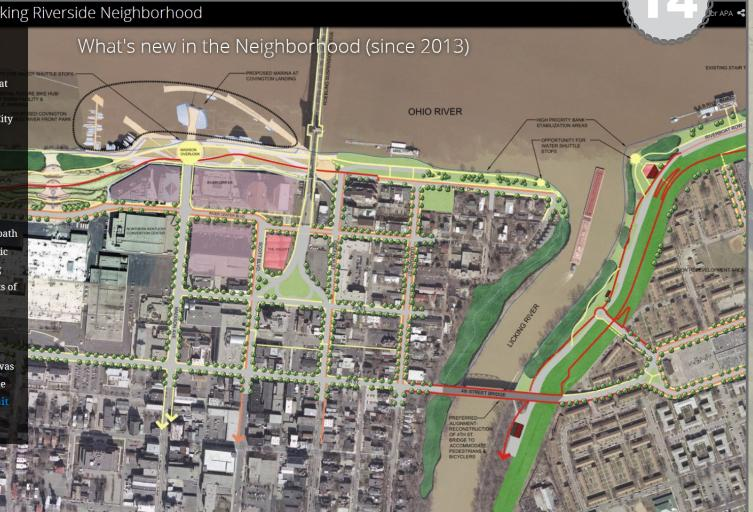
NKYmapLAB Historic Licking Riverside Neighborhood



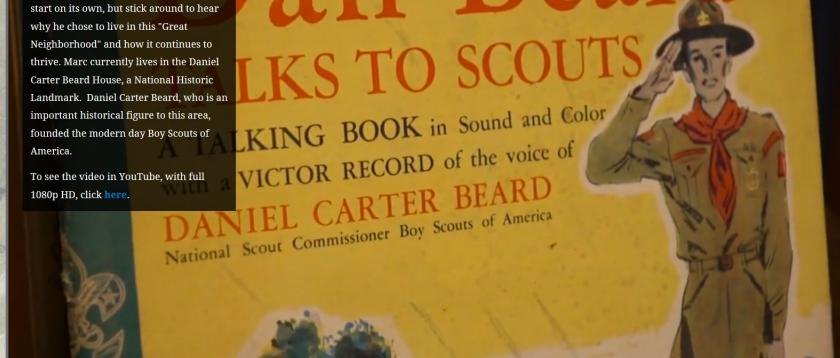
						A-1-0
NKYmapLAB Historic Lick	ing Riversic	le Neighborhood				2
Richard Hunt - Business Owner		What's new in	the Neighborl	hood (since 2013)	1	
 Richard owns "Roebling Point Books &		AV MAN				
Coffee" on Garrard Street in Historic						


NKYmapLAB Historic Licking Riverside Neighborhood

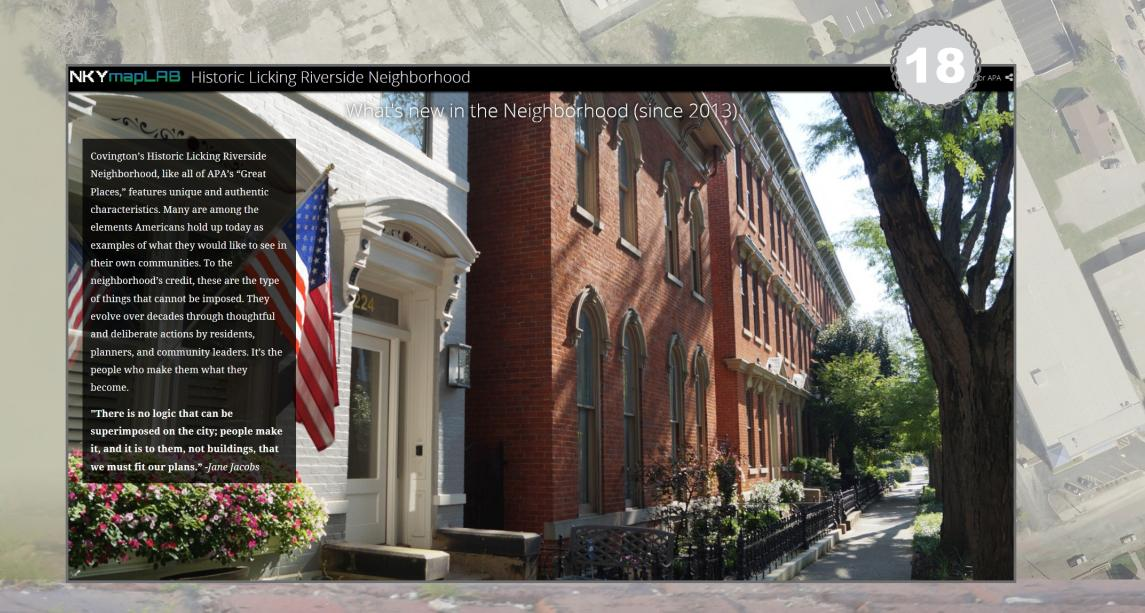
Riverfront Commons by This 11.5 mile walking / biking path that runs along the south bank of the Ohio River (from the City of Ludlow to the City of Fort Thomas) is currently a work in progress. Eco-system restoration. iverside stabilization, economic evelopment and recreation are enefactors of this development hen completed, the 15-20 foot wide pa vill feature open park space at strateg oints along the river, accommodating ooth walkers and bikers. Several points o cess will provide easy linkage to borhood, residential, business ertainment and historic districts In August 2016, Riverfront Commons wa onored as the "Trail of the Year" at the urth Annual n Cincinnat

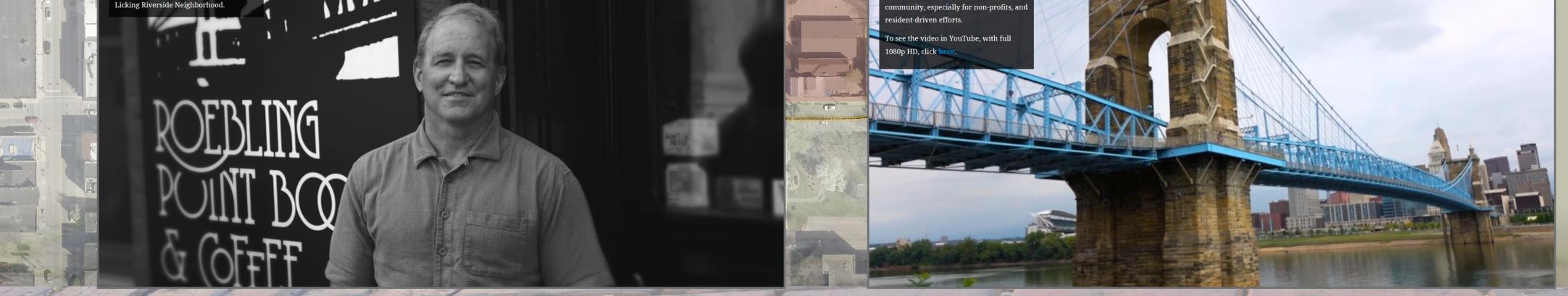














The Historic Licking Riverside Neighborhood received APA's "Great Neighborhood" designation in 2013. The neighborhood has a long standing tradition of civic engagement and preservation efforts that makes it one of the premier historic districts in Greater Cincinnati. More information can be found at: <u>linkgis.org</u>

"There is no logic that can be superimposed on the city; people make it, and it is to them, not buildings, that we must fit our plans."

Jane Jacobs



August 2016 Volume 2: Map 7

Northern Kentucky mapLAB is a copyrighted, published product of Planning and Development Services of Kenton Cou The goal of the initiative is to analyze a wide variety of tabular data and present them in a more visual format that facilitates understanding by the public and its elected leaders. Suggestions for future analyses are always welco

Featured Data Sources www.direction2030.org www.linkgis.org www.planning.org www.southbankpartners.com

@NKYmapLAB





2016 KY-APA 2015 KY GIS Map Gallery